International Journal of Engineering Research in Computer Science and Engineering (IJERCSE)

Vol 9, Issue 7, July 2022

Computerized Reasoning Based Portable Following and Radio Wire Pointing in Satellite Earthly Organization

^[1] Sudeep Sagar, ^[2] Siddharth Shukla, ^[3] Akankasha K A, ^[4] Tejaswini Mohanty, ^[5] Surakshith Shetty, ^[6] Spandana S G

^[1]^[2]^[3]^[4]^[5] Dayananda Sagar Academy Of Technology And Management, Bangalore, Karnataka, India.

^[6] Faculty, Dayananda Sagar Academy Of Technology And Management, Bangalore, Karnataka, India.

Corresponding Author Email: ^[1] sudeepsagar180@gmail.com, ^[2] shuklasiddharth781@gmail.com, ^[3] akankshaka692@gmail.com, ^[4] fortquince@gmail.com, ^[5] msuraksh@gmail.com

Abstract— Unique lately, versatile administrations have grown quickly and customary satellite-earthbound Networks have been not able to help them. We are confronted with the issues of how to find portable terminals precisely and process the information we gathered rapidly to diminish correspondence pressure. To tackle this issue, this paper concentrates on a pointing and following strategy in light of man-made reasoning for versatile stations and terminals in satellite-earthbound organization, to ensure that our versatile stations and terminals would be able access best receiving wire signal and experience the ill effects of different stations or terminals. A man-made intelligence based self-learning (ASL) network system is intended to help sifting and right unique testing information, portable following of versatile stations and terminals, and unaided satellite determination and receiving wire change plot. Profound learning of authentic data information of stations and terminals to accomplish continuous pointing and following, and foresee the dispersion of stations and terminals sooner or later in the future. At last, the ASL is contrasted with existing frameworks with measure their usefulness and convenience.

I. INTRODUCTION

With the quick development of portable administrations upheld by satellite-earthbound organization, the two information transmission and information investigation require an ever increasing number of assets and time utilization. Thus, it is turning out to be increasingly troublesome to offer great types of assistance in satellite earthbound organizations. As the quantity of versatile stations and gadgets keeps on expanding, the nature of administration of customary satellite-earthly organizations is probably going to decline. In addition, the cell phone's development direction is exceptionally muddled, and the conventional satellite earthbound organization is hard to adapt to the correspondence of different complex cell phones rapidly. Along these lines, man-made reasoning based on data assessment and adaptable pointing system following the stations or terminals are considerably huge. Many analysis have basis for taking apart range of data related to earthbound-satellite association for improved updating of the associated business. Not with standing, these techniques don't think about the impact of enormous data. Current fake information advances could be facilitated with geo-spatial informative study with the objective that we can initiate geospatial information variety, smart data assessment and geo-spatial data driven applications. In this manner, computerized reasoning can be applied to the plan and activity of satellite earthbound organizations. We partition

this strategy into three stages: information examination, information procurement, and input change. In any case, how would we further develop.

Our versatile correspondence administrations' quality on satellite earthly organization? Solo learning and support learning prove to be useful right now. During conveying among ground stations and satellites what's more, terminals associated in earthbound-satellite, we require to precisely point and follow the convenient goal. This is due to the overall improvement between terminals, satellites or stations requires changing the direction of satellite radio wire over a potential open door toward get the best transmission gathering need. Concerning the adaptable organizations corresponding to earthbound-satellite association, uneven ground layout will cause outrageous aggravation in compact carrier, and the getting wire azimuth and ascent of ground flexible station or terminal will change rapidly. This paper puts advances a man-made intelligence based self-learning system of insight association control, helped by counterfeit insight and thinks about the nature of portable correspondence on satellite-earthly organization, and it investigates a better approach to integrative joint effort and association with versatile targets. In the first place, we really want to consider multi- mode insight data, utilizing different kinds of sensors to see data about moving targets. Then, at that point, versatile pointing and it are laid out to follow model. Likewise, we utilize unaided figuring out how to satellite-earthbound organization to permit procure information from various conditions and train, improve



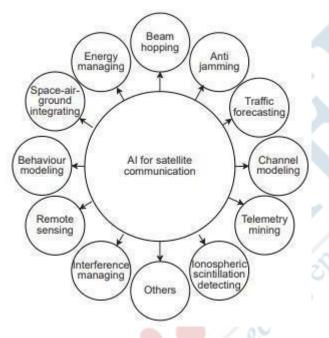
International Journal of Engineering Research in Computer Science and Engineering (IJERCSE)

Vol 9, Issue 7, July 2022

portion of asset, and figure out how to plan its assignments.

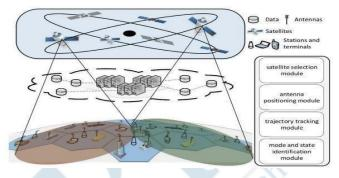
II. AI LAYERING NETWORK FRAMEWORK

The pointing and following control of a satellite receiving wire, are key advances of satellite correspondence, and computerized reasoning innovations can possibly work on the presentation. Despite the fact that radio wire pointing has been concentrated in the previously mentioned works, the gave conversations are not sufficiently significant, and radio wire pointing issues related the ideal receiving wire point and time utilization decrease ought to be additionally investigated. Because of the vulnerabilities connected with position and climate of radio wire, satellite elements, and complex framework activity climate, the customary receiving wire controlling mode has numerous impediments, and can scarcely consider the impact of different variables, which prompts a tedious changing the radio wire and trouble in observing the most grounded signal getting point.



III. NETWORK FRAMEWORK OF ASL

The ASL network structure is spread out as shown in figure for data isolation and change, directing and following of convenient stations along with terminals, also independent satellite decision and how flexible stations and terminals can change their radio wire. This structure of the system basically integrates the getting wire pointing module, state ID and mode modules, bearing following module, and the satellite decision module for [2] the relavent stations and terminals. Several sensors areready on versatile stations and terminals, including whole-area identifying instrument, inclinometer, get signal level, inertial course, GPS, compass, gyro compass and units. The inclinometer likewise, gyro compass are fundamentally used to perceive and change the getting wire point of the stations and terminals, then, at that point, further develop the data transmission idea and the sensible part of information by changing the getting wire point and picking the by-and-large fitting satellite. The above mentioned instruments are used to help the pointing and following of respective adaptable stations as well as terminals.



Gotten together with electronic thinking method, the accumulated valid data from corresponding sensors can maintain self -learning, for instance, speed, course and point which we can use to predict the future spot of flexible stations and terminals, then it can quickly change the getting wire pointer but again picking the connected satellite when it is changing its position, [1] which leads to redesigning the corresponding idea of the association. The "ASL" structure similarly takes on present inclinometer or electronic compass on the satellites, by merging with embedded control unit to reach analyzer, the pointer of compact stations as well as terminals could be executed precisely to engage the convenient stations or terminals of a planet to collect most limited wire signal and complete the data correspondence. This plan will decrease the correspondence impedance of satellite correspondence by the natural association of connecting stations and terminals inside a particular reach.

IV. VERSATILE POINTING, FOLLOWING OF STATIONS AS WELL AS TERMINALS

We can decrease the impact of weakness achieved from obstaclesalong with various factors in addition other satellites andversatile stations on the clear data. Besides, to chip away at the affirmation of the development strategy for the compact terminal, we inspected the verifiable-learning method sticking to the inference framework, which can uncommonly foster the [3] development affirmation of the versatile stations and terminals. Likewise, we use an effective yet unique perceptual reasoning framework to diminish the weakness of self affiliation and information dependence in the problem-assessment cycle. While operating development state affirmation of versatile stations as well as terminals, recording all movement in unbelievable cycles will isolate key layouts with the objective that close by direct features can be safeguarded while arranging information to low-layered complex spaces. Then, we use the assist vector

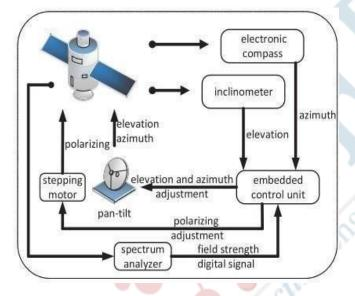


International Journal of Engineering Research in Computer Science and Engineering (IJERCSE)

Vol 9, Issue 7, July 2022

with machining to bunch to set up key housings, accomplice the basic edges with the fundamental development code set to reach the development state affirmation. After a development state of the station and terminal can be perceived, the pointier is then reached with the assessment of the remote distinguishing picture (RS) processed by the satellite.

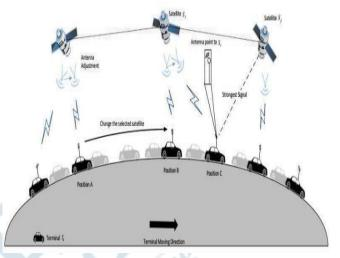
Before getting the RS, the change of satellite pointer is required, to guarantee that the satellites can cover all parts of the terrain. Also, several compact stations as well as terminals on the terrain, by-and-large talk with the satellites. The radio wire [4] acquainted with electronic compass and inclinometer will precisely command the places of azimuth and ascend, as described in Figure. One side of the reach analyzer is related with the sign line of the satellite radio wire LNB (Low Commotion Block) meanwhile the contrast of it is related with the recipient satellite, and the high level indication of field strength is inputted to the embedded control unit. It can conclude whether field power of satellite become the most grounded level, while later it can turn the LNB of wandering motor to achieve appropriate sign.



V. ANTENNA ADJU<mark>STMENT A</mark>ND SATELLITE SELECTION

In satellite-natural associations, the radio wire azimuth and rise of flexible stations as well as terminals will fluctuate with satellites with corresponding regions. To reach this explanation, getting wire light emanation flexible station or terminal necessities to highlight the way with the fixing sign.

From the Figure underneath, a compact terminal will alter the picked station with more grounded signal-wave when it travels from point A to B. If the terminal appears at position C, the getting wire centersto [6] satellite Si, suppose there exists satellite Sj with the most grounded signal among contender satellites, but featuring Sj needs to move the getting wire to a wide spectrum. Thus, the advantages of the convenient satellite or terminals are associated with both the strength of the sign as well as the place of upset, which are comparative with the strength of the sign and on the other hand relating to the mark of turn. To get a garnish sign, the top-layered identifying information which assists satellites along with compact station and terminal over every characteristic is accumulated without skipping a beat.



Just a restricted next activity in the movement space. At long last the engine responds to this activity and gets the following perception. By ceaselessly spinning through the above cycle, the quest for the cresting signal course can be accomplished.

VI. SYSTEM COMPARISON

To assess the proposed receiving wire pointing and following strategy, this paper looks at the ASL organization structure with some current satellite receiving wire pointing and following strategies. Dybdal and Soohoo planned a pointing also, following method (PATT) for restricted pillar width satellite receiving wires for a predetermined number of exhibit radio wires when speaking with scantily circulated area clients over a wide inclusion region.

This method uses an expansion of the pseudo-arbitrary code and receiving wire following procedures to give enrolment of the whole inclusion region to the wanted geographic area as well as [5] procurement and following by individual clients. The following purposes two shafts in a solitary heartbeat to give following data in a single plane and resulting estimations in symmetrical planes to decide rakish position.

Aubert coined the concept of Astrium's Eurostar E3000 radio wire worldwide situating structure (ATS) monitored by the essential fly on KASAT along with Astrium. They basically further fosters pointing accuracy of getting wire and presents the capability of the radio wire worldwide situating structure, which showcases the ability to discard enormous misguided missteps from stations move or cover change.



5...developing rest

International Journal of Engineering Research in Computer Science and Engineering (IJERCSE)

Vol 9, Issue 7, July 2022

Systems	Artificial intelligence	Artificial adjustment	Trajectory prediction	Data sensing and analysis	Error processing	Energy reduction	Service area
ASL	yes	active	yes	measurement and deep learning	yes	yes	land and sea
PATT	no	active	no	measurement	yes	no	land and sea
ATS	no	passive	no	measurement	yes	no	land and sea
SBAS	no	active	no	measurement	no	no	sea

Gan and Yu backboned a space based increment structure (SBAS). As depicted in Table, by embracing man-made reasoning based information examination, the ASL network-frame could include data [7] assessment anytime result quickly and achieve accurate bearing figure, thusly recognize more useful pointing and following to help enormous degree convenient organizations in satellite-natural association.

VII. CONCLUSION

The pointer following for compact terrain stations as well as terminals in correspondence system can be recognized by using man-made awareness. The ASL network-frame is for pointing and following, and supporting performance satellite decision and radio wire change. Then, at that point, getting wire change is achieved by taking into account the yield of pointing or following. Satellite assurance getting wire change for fixing transmission is recognized by solo learning. Finally, the proposed ASL network frame structure differentiates a couple of pre-existing structures by measuring their handiness and usability of pointing and followingsomething very similar.

REFERENCES

- [1] Wenjing Xiao, Rui Wang, Jeungeun Song, Di Wu, Long Hu, Min Chen; "AI based Satellite Ground Communication System with Intelligent Antenna Pointing."
- [2] Qiang Liu, Jun Yang, Chaojian Zhuang, Ahmed Barnawi, Bander A Alzahrani; "Artificial Intelligence Based Mobile Tracking and Antenna Pointing in Satellite-Terrestrial Network."
- [3] Tsvetkovskaya, N. V. Tekutieva, E. N. Prokofeva, A. V. Vostrikov; "Methods of Obtaining Geospatial Data Using Satellite Communications and Their Processing Using Convolutional Neural Networks.
- [4] Yonghwa Lee and Jihwan P. Choi; "Performance Evaluation of High-Frequency Mobile Satellite Communications"
- [5] Fares Fourati and Mohamed-Slim Alouini; "Artificial intelligence for satellite communication: A review"
- [6] Tien M. Nguyen; "Advanced Mathematical Modelling of Machine Learning and Artificial Intelligent Addressing Satellite Transponder Distortions"
- [7] Feilong Tang, Long Chen, Xu Li, Laurence T. Yang, Luoyi Fu;" Intelligent Spectrum Assignment Based on Dynamical Cooperation for AI-Satellite Integrated Networks"